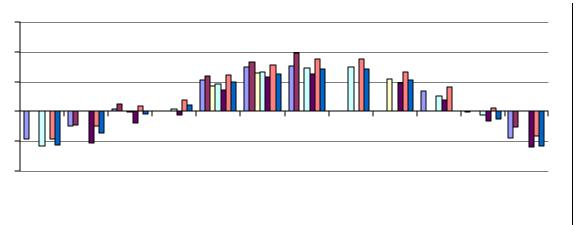
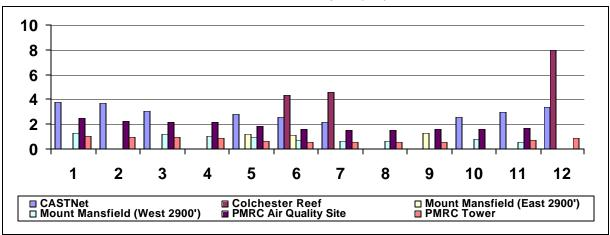
## Mean Air Temperature (degrees C)

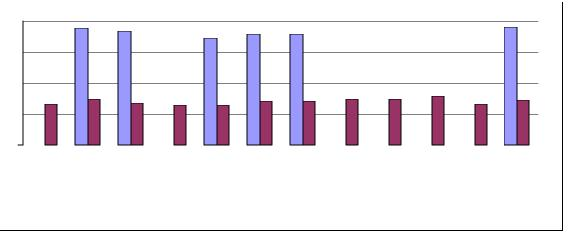


### Mean Horizontal Wind Speed (m/s)

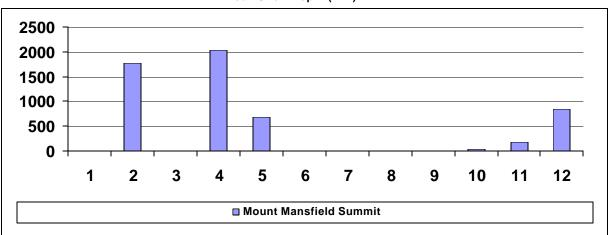


Mean Resultant Wind Speed (m/s)


## Mean Barometric Pressure (mb)



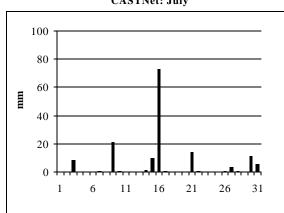
## Mean Snow Depth (mm)



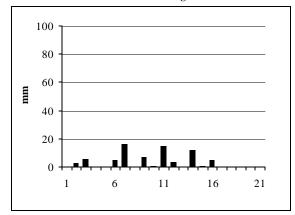
## Mean Water Temperature (degrees C)



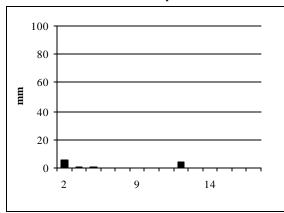




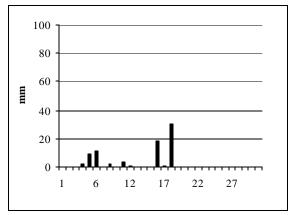
### **CASTNet: August**



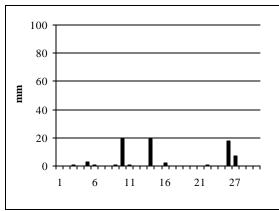
CASTNet: September



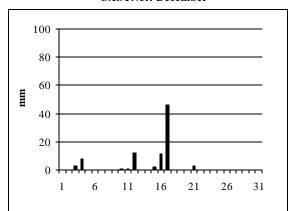
CASTNet: October



CASTNet: November



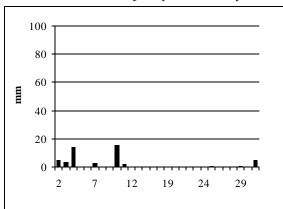
**CASTNet: December** 



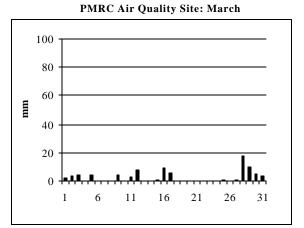
	•	
I.		

# **Total Daily Precipitation** Mount Mansfield Summit: July

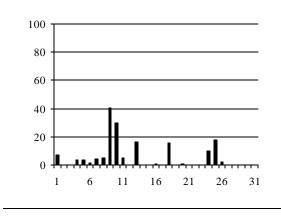
PMRC Air Quality Site: January



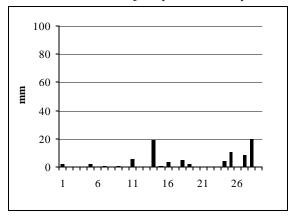
D16D G 11 G 11 G1 15



PMRC Air Quality Site: May



### PMRC Air Quality Site: February



PMRC Air Quality Site: April

